



Airport Land Use & City of Inglewood Collaboration Meeting Inglewood Basketball and Entertainment Center

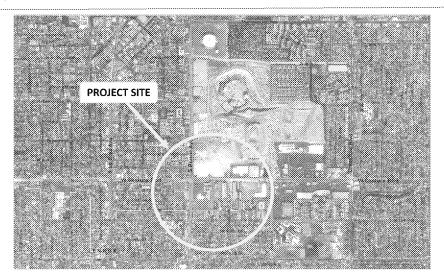


May 15, 2019


Agenda

- 1. Project Location
- 2. Existing Conditions
- 3. Project Site Plan
- 4. Project Entitlements
- 5. Noise Contour
- 6. Project Timeline
- 7. Blank Matrix on Consistency Analysis

Inglewood Basketball & Entertainment Center (IBEC) Project Location



IBEC Project Site




Existing Conditions: Active Uses








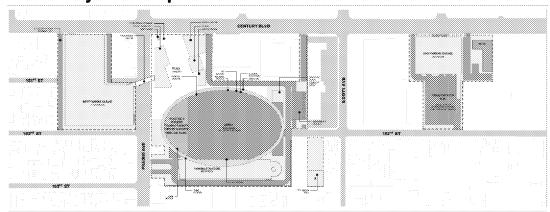








IBEC Project Components



- Arena: 18,000 to 18,500 capacity
- Practice and Athletic, Training Facility: 48,000 sf
- Team Offices: 71,000 sf
- Sports Medicine Clinic: 25,000 sf
- Retail/Food & Drink: 48,000 sf

- Parking Plazas and Open Space: 80,000 sf
- Hotel
- Parking
- City Well
- Pedestrian Bridges

Entitlements

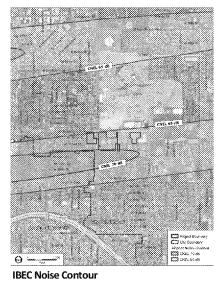
Approvals


- City of Inglewood Certification of EIR and CEQA Findings Resolution
- General Plan/Specific Plan Amendments: Conforming changes to Land Use Element, Circulation Element, Noise Element, and Inglewood International Business Park Specific Plan
- Zone Text Amendments and Zoning Map Amendment Ordinances
- Sign Overlay Zone Change and Master Sign Plan Ordinance
- Street Vacation Approval Resolution
- Disposition and Development Agreement (DDA) and Development Agreement (DA), including Design Guidelines/Landscaping Plan and Implementation of Public Art Requirements
- Subdivision Map Approval Tentative Tract Map

Other

- Los Angeles County Airport Land Use Commission determination of consistency with LAX Airport Land Use Plan
- Well Relocation Permits (LA County Public Health Drinking Water Program)
- FAA No Hazard Determination

Noise Contour Comparison





IBEC Project Schedule

